English

IWATE

MOVIE


Experience amazing Miyako through

videos!

Miyako City, Iwate Prefecture Sightseeing Guidebook

The easternmost town of Honshu

 \Box appealing colors of Miyako





What are the colors of Miyako?

Jodogahama Eternal Green is reminiscent of the serene and clear sea, evergreen pine trees, and white rock formations of the beautiful Jodogahama Beach. The color was selected by citizens as a collaborative effort led by Miyako City and the Japan Local Color Association. In addition to Jodogahama Eternal Green, there are many other charming colors throughout the city. Why not try to find your own



INDEX

- 1... The Colors of the Sea
- 2... The Colors of the Mountains
- 4... Jodogahama Beach Petit Trail
- 6... Recommended Activities
- 8... Miyako Central Area Walking Guide
- 10... Taro and Omoe Peninsula Area Guide
- 12... Kawai and Niisato Area Guide
- 14... History and Culture
- 16... Miyako Gourmet Palette
- 18... Hometown Tax Program: Popular Thank-You Gifts
- 19... Event Calendar
- 20... Map & Accommodation Guide
- 22... Access Guide





Welcome to City, the easternmost town of Honshu.

Miyako City is the easternmost town of Honshu, with a breathtaking coastline facing the Pacific Ocean. It offers dynamic natural art, scenic spots like Jodogahama Beach and the Sannoiwa Rocks within Sanriku Fukko National Park, as well as delicious seasonal delicacies from the abundant fishing grounds of Sanriku, such as fresh sea urchin, salmon, and cod, activities like trekking on Mt. Hayachine, known as one of the 100 most famous mountains in Japan for its flowers, and coastal trekking. There's plenty to enjoy here.



Sanriku (Fukko National Park

Sanriku Fukko National Park was established in 2013 to contribute to the recovery of the Sanriku region, which was affected by the Great East Japan Earthquake. It expanded the previous Rikuchu Kaigan National Park and covers approximately 250 km north to south, from Hachinohe City in Aomori Prefecture to Ishinomaki City in Miyagi Prefecture.

Miyako City is located near the center of this park and offers a variety of attractions including prominent scenic spots along the Sanriku coastline such as Jodogahama Beach, as well as Cape Todogasaki, which is the easternmost point of Honshu. The coastal area is home to unique plants and animals like black-tailed gulls and red pines, and a diverse fishing culture.











tsunami disasters.







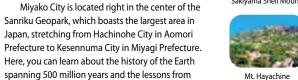
Midinoku Coastal Trail











In this pamphlet, you will find symbols (🚺) indicating a Sanriku Geopark site.

A Geopark, also known as an "Earth Park," is a place

where you can learn and enjoy everything about the

Earth, its formation, ecosystems, culture, and



This is just the tip of the iceberg! Learn more about Sanriku Geopark










Before hitting the trails or going for a stroll, be sure to visit the Jodogahama Visitor Center. Trail town Miyako https://trail.jodogahama-vc.jp

The Michinoku Coastal Trail spans over 1,000 kilometers from Aomori to Fukushima Prefecture. To welcome hikers along Japan's largest long trail, Miyako City promotes its "Trail Town Miyako" initiative based at the Jodogahama Visitor Center, offering information on recommended routes, hiker support facilities, and more.









Sannoiwa Rocks





A unique rock formation consisting of the "Otoko Iwa" (Man Rock), "Onna Iwa" (Woman Rock), and "Taiko Iwa" (Drum Rock). The "Otoko Iwa" stands impressively at a height of 37 meters, displaying incredible force. The striped pattern created by geological layers dating back approximately one hundred million years forms an





A scenic spot where the waves crash and spout out from a marine cave beneath the rocky area to the surface. The higher the waves, the more the tide surges and sprays, sometimes reaching a maximum height of 30 meters.

nauiries/Tel. 0193-68-9091





Cape Todogasaki, located on the Omoe Peninsula, is the easternmost point of Honshu. It features the approximately 34-meter tall Todogasaki Lighthouse and the Monument of the Easternmost Point of Honshu, offering a view of the vast Pacific Ocean stretching out before you.

Inquiries/Tel. 0193-68-9091 (Tourism Section, Industrial Promotion Dept., Miyako City)





as "paradise on earth," this is one of the most iconic scenic spots in the Sanriku region, Jodogahama Eternal Green has been selected as the official color of the region, featuring the contrast between the white rhyolite formations, the green of the pine trees, and the blue of the sea. The spot has been selected as one of the 100 best beaches for swimming and 100 most scenic fragrance spots by the Ministry of the Environment.

Miyako City sightseeing boat "Miyako Umineko Maru'

Connecting Desaki Pier and Jodogahama Beach, this sightseeing boat takes you through the highlights of the Sanriku Geopark, offering views of attractions such as Candle Rock. On the second-floor deck, you can enjoy a 360° panoramic view and even feed the black-tailed gulls.



Witness the paradise-like beauty

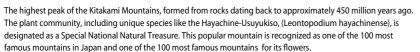
from both the land and sea.











Inquiries/Tel. 0193-76-2111 (Kawai General Office)



Mt. Kabutomyojindake



At an elevation of 1,005 meters, Mt. Kabutomyojindake offers a view of triangular rock peaks in the Kuzakai Highlands. Popular among families, it takes about an hour to climb. The rocky summit resembles a kabuto (Samurai helmet), and legend has it that Abe no Sadato's armor is enshrined here.

Inquiries/Tel. 0193-76-2111 (Kawai General Office)





Roadside Station Kuzakai-kogen

A roadside station along National Route No. 106. It features a food court and a popular shop selling local perilla products.

Inquiries/Tel. 0193-77-2266 kuzakaikogen



Kuzakai Highlands Walking Center

Hayachine-Usuyukiso (Leontopodium hayachinense) One of the endemic species found in

the serpentinite rock areas of Mt.

white flowers similar to edelweiss.

The blooming season is from late

Hayachine. It produces delicate

Offers panel exhibitions on the surrounding nature and walking information. Convenient as a base for mountain climbing.

nquiries/Tel. 0193-77-2266 kawai-shisho/kuzakaiwalkingo





Campsites in Miyako



Taimagura Campsite

Located in Taimagura, which means "a path leading into the depths of the forest" in the Ainu language, this campsite offers permanent tents that can be enjoyed without having to bring your own. There are also free sites available without reservations. Facilities such as a kitchen building, showers, and drum can BBQ stand rentals are also provided. Closed during the winter season from

Inquiries/Tel. 0193-78-2031 (Taimagura Campsite) Tel: 0193-78-2116 (Hayachine Sanso Cottage) https://genkisha.com/camp







2 Anegasaki Auto Campsite

This campsite is located adjacent to Kyukamura Rikuchu-Miyako. It features 13 designated grassy auto sites with 15A AC power outlets and private cooking facilities, as well as 20 free sites surrounded by lawns and trees where you can pitch your tent wherever you prefer. The hotel's large communal bath can also be used by campers.

Inquiries/Tel. 0193-62-9911 (Kyukamura Rikuchu-Miyako) https://www.qkamura.or.jp/miyako/camp/



3 Aneyoshi Campsite

The easternmost campsite of Honshu, located on the Omoe Peninsula, Equipped with grassy sites and a cooking facility, it serves as a convenient base for Cape Todogasaki trekking.

Inquiries/Tel. 0193-68-9091 (Tourism Section, Industrial Promotion Dept., Miyako City)





4 Heigawa River Auto Campsite

An auto campsite within River Park Niisato. In addition to regular auto sites, there are camper van sites and free tent sites, equipped with facilities like washing machines and showers. When staying, you'll receive a bathing ticket for the adjacent bathing facility Yuttari-Kan.

Inquiries/Tel. 0193-72-3811 (River Park Niisato) http://www.miyakoyuttari.jp surrounding/index.html





5 Outdoor Activity Center Campsite

A popular campsite for solo camping and winter camping enthusiasts. Located along the Tashiro River, it's surrounded by abundant nature, offering opportunities for activities like cherry blossom viewing in spring and autumn leaf viewing, as well as nature walks and stargazing

Inquiries/Tel. 0193-64-8054 https://www.city.miyako.iwate. jp/shogai/yagaikatudo_sisetu.



6 Genbeidaira Highlands Campsite

A campsite located deep in the remote mountains. It's a hidden gem for advanced campers who want to enjoy untouched nature. The management building has toilets and a cooking area. Please note that spring water is the only water source.

Inquiries/Tel. 0193-68-9097 (Agriculture and Forestry Section, Industrial Promotion Dept., Miyako City) Address: 98-6, Dai-9-chiwari, Kariya, Miyako



Kuzakai Highlands Campsite

A campsite located at the border between Miyako City and Morioka City, in the Kuzakai Highlands. Situated at the foot of Mt. Kabutomyojindake and right next to the Kuzakai Highlands Walking Center, this campsite features natural lawn campsites.

Inquiries/Tel. 0193-77-2216 (Kuzakai Highlands Walking Center) https://www.city.miyako.iwate. jp/kawai-shisho/kuzakaiwalking





Approx. 10 min

Tategasaki Observatory

A 10-minute walk on the promenade from the Visitor Center. From this 7-meter-high observatory, you can overlook Miyako Bay and the Omoe Peninsula.

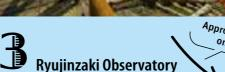
含当

Follow this petit trail to fully enjoy Miyako's sea,

indulge in gourmet experiences, and explore the

nature and views around Jodogahama Beach!





An observation point overlooking Desaki Pier and the city center of Miyako. This open space offers a nice view and is equipped with tables and benches where you can leisurely enjoy



Model route /

Designated National Scenic Spot Jodogahama Beach

Dream can crafting You can make your own

Why not create your own

time capsule?

You can reach Jodogahama Beach in about 10 minutes from the Fishery Science Museum. It's a scenic spot with a striking contrast between the white sandy beach and the blue sea. In the area, there is also a monument inscribed with a poem of Miyazawa Kenji and a tsunami memorial monument.

Inquiries/Tel. 0193-68-9091



How about painting a picture on a scallop shel



Trail town **MIYAKO**

This website shares information about th Michinoku Coastal Trail. Discover model courses and hiker support information for the Mivako area!

Iwate Prefectural Fishery Science Museum

Opened as the first specialized fisheries science museum in Japan, here you can learn about the cultivation and fishing methods of Iwate's seafood products such as wakame seaweed, salmon, abalone, scallops, and sea urchins. You can also make a reservation to learn how to remove the core of wakame seaweed.





Coastal Walking Path

Inquiries/Tel. 0193-65-1690

Jodogahama Visitor Center

A base for exploring Jodogahama Beach. In addition to

exhibits about Jodogahama Beach and the nature of the

Sanriku Coast, there is a lounge and parking area.

From Jodogahama Visitor Center, you can reach Jodogahama Beach in about 20 minutes by following the coastal walking path. For those with a car, the parking lot No. 1 is convenient.

Seatopia Naado

(Roadside Station Minato Oasis Miyako)




Hiking trail Jodogahama Beach Iwate Prefectural Fishery Science Museum

Jodogahama Rest House

There is a souvenir shop offering local products from Miyako, and a restaurant with vast glass windows overlooking Jodogahama Beach. It's equipped with changing rooms and showers, making it a convenient base for trekking and

Inquiries/Tel. 0193-62-1179





Mt. Usuki

A small hillside park located behind Jodogahama Beach. The walking path that leads to Jodogahama Beach is a scenic route where you can fully enjoy the nature of Miyako through



Odaiba Observatory

You can enjoy views of Jodogahama Marine House, the boat boarding area, Oku-Jodogahama, and the Omoe











Recommended activities &







Embark on an experiential journey to fully enjoy the nature and culture of Miyako, including places like Sanriku Fukko National Park and Sanriku Geopark, with all your senses.

Blue Cave Sappa Boat Cruise

Set out on a small boat to reach the Blue Cave located in Miyako Bay. This 20-minute cruise also takes you around notable spots within the bay, such as Sainokawara (Children's Limbo) and Chinoike (Blood Pond).

Jodogahama Marine House

In addition to the enjoyable Sappa Boat cruise, there is also a rental boat service and a restaurant that offers seafood ramen and grilled seafood Inquiries/Tel. 0193-63-1327







Miyako City sightseeing boat "Miyako Umineko Maru"

A sightseeing cruise that takes you to the famous spots of Jodogahama Beach and Sanriku Geopark. Enjoy a relaxing sea journey on this two-story catamaran with an 80-passenger capacity and barrier-free design.





ou can board and disembark either at Desaki Pier or Jodogahama Beach. Tickets are available at the catopia Naado (Roadside Station Minato Oasis Miyako) ticket counter and at the Jodogahama Beach

nformation] Operation starts at 9:00 AM, Duration of tour: 50 min., Number of tours 5 to 7 peration on Tuesdays (operates every day in July and August), Special schedule applied in ths, Operations may be suspended due to sea conditions, etc., Fee: Adults ¥1,500, Children



Beaches

All beaches equipped with showers and toilets!





area. Selected as one of the 100 best beaches in Japan for swimming by

Masaki Kaigan









Bin-Don

Miyako's new specialty, Bin-Don, is a local dish which offers the experience of a local-style rice bowl which allows you to pour seasonal ingredients from Miyako in a milk bottle over rice themselves

Disaster Prevention Tour Guide

A guided program to learn about the details and lessons of the Great East Japan Earthquake and Tsunami, and to contemplate natural disasters and disaster preparedness. A 60-minute standard course and a 120-minute disaster study and disaster prevention eco-tour course are offered.

Inquiries/Tel. 0193-77-3305 (Disaster Prevention Tour)

Check this out too

A facility that displays the remains of the former campsite's kitchen and restroom, as they were when they were struck by a 15-meter tsunami during the Great East Japan Earthquake. You can understand the threat of tsunamis and the importance of





A newly developed seaside park at Desaki Pier. Amidst the sea breeze, you can enjoy time by the sea while listening to the calls of the black-tailed gulls, and relax at the observatory, lawn area, and tidal pool. There is also a fishing area by the sea.

Shiokaze Park

Inquiries/Tel. 0193-64-2221 (Miyako Public Works Center, Iwate Prefecture Coastal Wide-Area Development Bureau)









Tsunami Memorial Park Nakanohama

evacuation firsthand.





Jodogahama 🌖 **Geo Guides**

Guided tours where you can explore the formation of the landscape and natural attractions of the Jodogahama area, a representative scenic spot of Sanriku Geopark.

nquiries/Tel. 080-5550-7666 (Jodo



Sanriku Coast 🍯 **Trekking Guides**

Trekking guides take you on a walking tour of the Miyako area along the Michinoku Coastal Trail, Japan's longest trail connecting the Sanriku coast.

Inquiries/Tel. 080-5550-7666 (Jodo









Sea kayak

How about kayaking in Jodogahama with an instructor? Programs ranging from 1.5 to 2 hours are available, catering to beginners and experienced

Inquiries/Tel. 0193-71-2345 or 090-4550-0250 (Sanriku Sea










Onatsupe


Known for the high



Easily accessible from Mivako Station.







Walk around town

Enjoy a stroll around the town center that extends from Miyako Station to leisurely explore shopping streets, savor local delicacies, and enjoy a walk through the town.



Regional Disaster Prevention Base Facility Eastpia Miyako

A community facility directly connected to JR and Sanriku Railway Miyako Station via the Cross Deck. Inside the facility, the Disaster Preparedness Plaza showcases exhibits and materials related to the history of disasters such as the Great East Japan Earthquake and Tsunami

Inquiries/Tel. 0193-63-4166





Station Front Trick Art

There are nine pillars lined up in the open space in front of Sanriku Railway Miyako Station. When viewed from different angles, three iconic scenic spots of Miyako appear.

Bicycle rental is available, with which you

can get around town easily!

Miyako Station Tourist Information Center

A tourist information center offering information about sightseeing, accommodations, and events in Miyako City. Free Wi-Fi and support in English are available.

Inquiries/Tel. 0193-62-3534

Miyako is also the perfect place for a workcation!

Enjoy a fulfilling workcation at accommodations with a good working environment such as Wi-Fi, and at workspaces in various facilities such as Eastpia Miyako.



Kuromori Shrine

Get some exercise with a 60-min. walk from Miyako Station to reach this shrine situated on the slope of Mt. Kuromori, designated as a municipal tangible cultural property. It's also associated with the legend of Yoshitsune's Flight North (p.15), where Minamoto no Yoshitsune is said to have trained.

iries/Tel. 0193-68-9091 notion Dept., Miyako City)



Miyako City Fish and

Vegetable Market

market offering fresh seafood and local souvenirs from the Sanriku region. The dining area serving seafood rice bowls and seafood ramen is particularly popular.

Inquiries/Tel. 0193-62-1521

Pa Pa

45







Miyako Town Gourmet

Ramen From traditional carly nondles in clear seafond

broth to hearty ramen

you can taste and

compare the unique

with pierity of coppings,

ilavois or each restaurant

Miyako's specialty, Bin-Don, is a local gourmet dish which offers the experience of a local-style rice bowl which allows you to pour seasonal ingredients in a bottle over rice themselves and eat it. Enjoy different ingredients and flavors from each restaurant and store.

Sushi

sustii in Mivako. Special nigitizand lingle diches made with resh seafood irom Sariril u that are

vel' worth the price are

Sweets

Enjoy a variety of Miyako sweets, from a well loved iono estabilished pustry shor with a history of 90 ycars, to a popular patisserie known for its guat milk pased nastries!



The Ku-Be website provides info on dining options in Miyako City Get all the food-related info about Miyako here!







Miyako Port, it has inclusive playe, ound equipment anu a basketoali court, niaking it a park where everyone can play to getile; regardless of pilysica ability or age.

Inquiries/Tel. 0193-68-9108 (Urban Planning Section, Miyako City)



Seatopia Naado (Roadside Station Minato Oasis Miyako)

A base for your journey in Miyako, featuring a ticket booth for the Miyako Umineko Maru sightseeing boat, a local products sales corner showcasing the bounties of Miyako's mountains and sea, a restaurant, and an information corner about tourism in the Sanriku

nquiries/Tel. 0193-71-3100





The area along the Pacific coast and National Route No. 45. It includes the Taro area known for the Sannoiwa Rocks and the Omoe Peninsula, home to Cape Todogasaki, the easternmost point of Honshu.

Taro Area



Sannoiwa Rocks

Roadside Station Taro

Tsunami Remains Taro Kanko Hotel

assan Observatory

Tsunami Memorial Park Nakanohama

Hideshima Island

Candle Rock

Taro Sta

Jodogahama Beach

Miyako Fish and Vegetable Market

1,000m 2,000

Miyako Sports Park Athletics Stadium sugaruishi Sta

> Miyako Omoe Fishery Activity and **Exchange Center**

Easternmost Point of Honshu Todogasaki Lighthouse 2km

Aneyoshi Campsite



offering a tourist information center, farmer's market, etc. Designated as a Key Roadside Station by the Ministry of Land, Infrastructure, Transport and Tourism.

Tel. 0193-87-3988 (Farmer's market)

Tel. 0193-77-3305 (Office) Closed: Varies by facility



Taro Shiosato Station

A tourism information center for the Taro area. This is where the Disaster Prevention Tour Guide reception is.

Monument of the

Cape Todogasaki



Zensukeya Shokudo

A popular restaurant known for its Fried Donko Fish Rice Bowl. Also offers takeout options from the farmer's



Kids' Park

A popular facility equipped with a lawn slide, ropeway, and other playground



Omoe Peninsula

Miyako Omoe Fishery Activity and Exchange Center Envadotto

The Omoe Peninsula is known for its premium ingredients such as abalone, sea urchin, and wakame seaweed. This facility offers the opportunity to experience fishing, processing, and enjoy local fisherman cuisine.



Inquiries/Tel. 0193-68-2301

Natural Wakame Seaweed Soft Serve Ice Cream Natural Wakame Seaweed Ramen

The Natural Wakame Seaweed Ramen featuring thick and crispy wakame seaweed from Omoe, and the unique Natural Wakame Seaweed Soft Serve Ice Cream are both popular choices.





Tsunami Remains Taro Kanko Hotel



Kaike the Disaster Prevention Your



Sannoiwa Rocks

odu supornele u tv me "čeralina" (ilveració oció, sco. Talkoniva Urran Arcia executing seratal promisery ou con gerage oses.



Greenota Sanriko Mivako

vaccorpinadurionadurinar. cannewironisticoms oficioso a large nublicibatio wid Gewof the Trofuc Ocean, Rush cashad rezinad dishratine ermos and evice alumationes

Inquiries/Tel. 0193-87-5111



and lightly-or, travel activities are




Gassan Sosewallon



Aneyoshi Campsite

juiries/Tel. 0193-68-9091 (Tourism Section, Industrial Promotion Dept., Miyako Cit







dround is/ocated/at/nelongituids/s//142/degice 04 iniquies 21 seconds East. To reach it, want for about thrustouthe bising track on Manyodis arnpring, as it records to a microscopion car.

or into fit one but #1 of each





The Kawai and Niisato areas are located along the Miyako-Morioka Connecting Road/National Route No. 106 which connect Miyako City with the inland. Access to Mt. Hayachine is available from this area.









Roadside Station Yamabiko-kan

A roadside station located at the midpoint between Miyako and Morioka, it teatures an outdoor kids, park, a farmer's market with local mountain delicacie, and a restaurant popular for its "Dragon illoudie! a delicious and spicy miso-flavored dish.

Inquiries/Tel. 0193-85-5011

Yakushi Lacquerware Crafts Center

Adjacent to Roadside Station Yamabiko karı it showcases lacquerware works unique to the Kawai area, known for its thriving forestry and lush forests. You can even play a lacquered plano.







Kitakamisanchi Museum of Folklore

94% of the Kawai area is covered by forests. The museum exhibits 1,345 artifacts from the "Mountain Village Production Fool Collection of the Kitakami Mountains," designated as an Important Tangible Folk Cultural Property by the Japanese government.

Inquiries/Tel. 0193-76-2167









Arca Guide

River Park Niisato

In addition to the Yuttari-kan lodging facility, this comprehensive recreational park features training facilities, a multipurpose sports field, and an auto-camping site. Located on a hill overlooking the Heigawa River, it serves as a base for outdoor activities and nature experiences in the Niisato area.

Inquiries/Tel. 0193-72-3800

Yuttari-kan (River Park Niisato)

This facility is available for overnight stays as well as day-trip bathing. Enjoy electric baths and jet baths while taking in the natural surroundings.



Yuttari-kan Banquette Hall (River Park Niisato)

A popular menu item here is the Beef Tongue Set Meal made with salt from Miyako. There is a variety of options including ramen and rice bowls. You can also enjoy their meals without staying overnight.

Iwaizumi Line Rail Bike

This rail bike activity involves pedaling a bike along train tracks that are no longer in use. Enjoy magnificent views on this 3-kilometer one-way journey.

nquiries/Tel. 080-5564-2310 (Wainai Kariya Regional Promotion Associat



Niisato Lifelong Learning Center (Genno-kan)



There is an exhibition half dedicated to historical floures born here. Bokuan Bengyu and Totion Shunyo, a corner dedicated to a writer of stories for children, Moichi Kurniko, and a nall featuring the works of photographer Fujita hirold, Admission free.

Inquiries/Tel. 0193-72-2019

Ayu fishing is also popular!

The Heigawa River and its tributary, the Kariva River, which flow through the Niisato area, are popular snots for mountain stream rishing. The ban on mountain stream fishing is litted in March and avuil (sweetfish) fishing in July.

Inquiries/Tel. 0193-62-8711 (Heigawa River Fishery Cooperative)





We introduce the history and culture of Miyako City, where human activities have continued since the Jomon period.



Sakiyama Shell Mound Jomon Forest Park



Sakiyama Shell Mound Jomon Forest Museum

Tel. 0193-65-7526 (Within the Sakiyama Shell Mound Jomor Forest Park Complex) Address: Sakiyama Shell Mound Jomon Forest Park Complex, 1-16-1 Sakiyama, Miyako City,





Jomon

Period

Shell Mound Remains from the Jomon Period Sakiyama Shell Mound

The Sakiyama Shell Mound near Anegasaki in Miyako City is a shell mound from the Jomon period, dating back to approximately 6,000 to 3,500 years ago, spread across the plateau. The first excavation survey was conducted in 1924, and it was designated as a national historic site in 1996.

At the Sakiyama Shell Mound, you can learn about the villages and shell mounds of the Jomon period. Extensive civil engineering works were carried out and a village and its plaza were developed here. Many remains have been discovered, including dwelling sites, stone arrangements believed to have been tombs, standing stones believed to have been symbols of the village, as well as pottery and stone tools.

The location of the historic Sakiyama Shell Mound settlement has been turned into a historic site park called Sakiyama Shell Mound Jomon Forest Park, where you can walk around and observe the standing stones from that time and reconstructed pit dwellings.





Yoshitsune's Legend **Escaping Further North**

Said to have committed suicide in Hiraizumi, after being chased by his older brother Minamoto no Yoritomo. Minamoto no Yoshitsune may actually have survived and escaped to the north. In the Sanriku Coast, there exist many shrines and temples that support the legend.

There are related locations within the city, such as Yokoyama Hachimangu Shrine where it is said that Yoshitsune and his followers stayed, Hangan Inari Shrine where it is said that Yoshitsune's armor was buried, and Kuromori Shrine where it is said that Yoshitsune dedicated Prajnaparamita.



Hangan Inari Shrine (Sawada, Miyako City)



Yokoyama Hachimangu Shrine

(Miyamachi, Miyako City)

Kuromori Shrine (Yamaguchi, Miyako City)

Miyazawa Kenji | 1896-1933

People associated with Miyako

Bokuan Bengyu | 1710-1782

Hei District, including the Miyako Kaido Road (present-day National Route 106), from the age of 46 until passing away at the age of 73.

the sea is laying lonely on the sand", which



Tottori Shunyo 1900-1932

begin his composition career at the age of 17 and created numerous hit songs such as "Kag no Tori" and "Sendo Kouta," actively performin as an enka singer and composer until the early



Saito Koko

Takuboku, who passed away at an early age in 1936. There are a memorial hall and a monument in her honor in Etsunagi, where she last taught as an elementary school

Kofun Period Asuka Period

Heian Period

following year, the former shogunate's forces were defeated in Goryokaku, Hakodate.

The Battle of Miyako Bay

The Boshin War began with the Battle of Toba-Fushimi in January 1868. It involved clashes between the forces of the former shogunate and those of the new government throughout Japan, and in May of the

On the eve of the battle in Hakodate, there was a surprise naval attack at Miyako Port carried out by

the former shogunate's forces, including Enomoto Takeaki and Hijikata Toshizo. Originally planned with three ships, the operation ended up being carried out with only the Kaiten ship due to adverse weather conditions. Though the Kaiten successfully made contact with the enemy's Koutetsu ship, it

shogunate's forces ultimately failed, but their daring tactics and courage continue to be remembered in

was helpless against the gatling guns mounted on the ship. The desperate strategy of the former









Togo Heihachiro



Hijikata Toshizo (1835-1869)



later generations.



Usukiyama Battle Memorial Monument







Kuromori Kagura is a touring ritual performance that takes place every New Year's through the coastal villages of the Sanriku region accompanied by Kuromori Shrine's Gongen-sama deity (a lion mask). It alternates between a southern route to Kamaishi City and a northern route to Kuji City every other year. This extensive and prolonged touring style of Kagura is unlike any other in Japan, and in 2006, it was designated as a National Important Intangible Folk Cultural Property. While the exact origins of this Kagura tour are unclear, a lion deity mask from the early Muromachi period has been found, and records confirm that the Kagura has been performed in its current form since at least 1678.

Jodogahama Battle of Miyako Bay Memorial Monument

Vivid green announces the arrival of spring: Miyako's Haru Ichiban early harvest wakame seaweed.



Wakame Seaweed

Nutrient-rich wakame cultivated in the tumultuous waves of Sanriku boasts a thick texture with a delightful crunch. Haru Ichiban early-harvest wakame eaten as shabu-shabu is truly exquisite.

Sea Urchins

Savor the flavors of Sanriku with this rich sweetness and smooth texture. In addition to salted sea urchin and grilled sea urchin, you'll even find bottled fresh sea urchin during the peak of





Sanma make their way to Sanriku after accumulating plenty of fat and riding the cold Oyashio Current. They are best enjoyed in a simple way, like as sashimi or grilled.





Salmon

Miyako boasts one of the highest catches of salmon n Honshu. Enjoy it in local dishes such as grilled salmon, hot pots, and Harako Soba which features lavorful salmon roe.



Blessed with the rich fishing grounds of Sanrik world's three major fishing grounds, Miyako b variety of seafood caught throughout the sea gourmet palette of food that will embellish yo







The colorful bottles have an appetizing appearance

Bin-Don

Local seafood rice bowls inspired by the fresh sea urchin sold in milk bottles in Miyako. Pour the seafood packed in the bottle onto rice and enjoy.



Miyako's octopus, including common octopus and North Pacific Giant Octopus, is available year-round. The fishing yield ranks among the top in Honshu. Enjoy its texture in sashimi or vinegar-marinated dishes.

Plump and shiny with a milky color and creamy taste Miyako's brand "Hanami Oysters"



Miyako's branded oysters are cultivated to a large size of 13-15 centimeters, available for only two months in spring. Their rich umami spreads throughout your



Abalone

Miyako's Ezo abalone are raised in the cold seas of Sanriku and nourished with quality kelp and other nutrients. The rich flavor and pleasing texture make this a premium ingredient for sashimi.



Vibrant orange flesh and delicious high-quality fat Indulge in Miyako's new specialty

Miyako Trout Salmon

In place of autumn salmon, Miyako offers sea-farmed trout salmon that are harvested from spring to early summer. They have excellent fat content and flesh color, and when served as sashimi, the high-quality fat melts in your mouth.







Under the theme of "Five Major Festivals," Miyako celebrates its winter seafood delicacies with a variety of events organized in collaboration with local accommodations and

Phase 1: Taro Salmon and Abalone Festival (Late November)

Phase 2: Miyako Salmon Festival (Early December)

Phase 3: Miyako Cod Festival (Late January)

Phase 4: Miyako Early Harvested Wakame Seaweed "Haru Ichiban" Festival (Early February)

Phase 5: Miyako Hairy Crab Festival (Early March)



Hairy Crab

The taste of hairy crab announces the arrival of winter in Miyako. Enjoy the rich and flavorful crab meat in dishes like crab soup, boiled crab, and deliciously sweet and creamy tomalley.



Cod

Cod fish from Miyako accounts for 80% of the total catch in Iwate. It's enjoyed in various ways including sushi, sashimi, hot pot dishes, and fried. It comes into season during the winter months.





Aged beef tongue slices seasoned with the salt from Sanriku Miyako. The gentle seasoning brings out the natural richness and juicy flavor of the beef tongue.



The thick and vibrant green wakame is known for its unique texture and abundant flavor and umami.



Dragon Noodles

An original ramen with a rich and spicy miso base, and the most popular dish at the restaurant inside Roadside Station Yamabiko-kan. Its spiciness and delicious flavors are addictive.



Senryo Otokoyama

Senryo Otokoyama is a local sake from Miyako City. Produced in a sake brewery located in a fishing town close to Jodogahama Beach, it is crafted using spring water that has been protected for over 150 years.



excellent durability and waterproofness.

Hometown **Tax Program**

Popular Thank-You Gifts

A diverse range of products are available,

miscellaneous goods.

from fresh and delicious seafood to

This wild grape juice is extracted from grapes cultivated and harvested in the Niisato area. It offers a balanced combination of acidity and sweetness, making it a nutritious beverage rich in polyphenols.



1) Miyako Cod Festival

Enjoy Miyako cod at food stalls offering fried cod and soft roe dishes. Held at the Miyako City Fish Market



2) Miyako Hairy Crab Festival

Live hairy crabs, boiled hairy crabs, and various other winter delicacies come together at this event held at the Miyako City Fish Market.



3) Jodogahama Night Market

Held at Jodogahama Beach in summer, this exciting festival features stalls, stage shows, raffles,



4) Miyako Port Cutter Race

Taking place at Miyako Port, each team competes in a thrilling race to showcase their speed.



'記書 Event Calendar

Ja	n.	New Year's Day	New Year Sunrise Cruise
		Late Jan	1) Miyako Cod Festival

Miyako Early Harvested Wakame Seaweed "Haru Ichiban" Festival

Early July 3) Jodogahama Night Market 3rd Sun. 4) Miyako Port Cutter Race Late July-Mid Aug. ... 5) Miyako Summer Festival, Marine Fireworks

Early Mar. 2) Miyako Hairy Crab Festival

1st Sat./Sun. Yamabiko Festa 1st Sun. Heigawa River Rafting Race Mid Sep. 6) Miyako Autumn Festival

Early Oct. Miyako City Industry Festival Mid Oct. Miyako Autumn Taste Festival 3rd Sun. Niisato Festival

Late Nov. Taro Salmon and Abalone Festival

Early Dec. 8) Miyako Salmon Festival



5) Miyako Summer Festival

There is a local performing arts stage, food stalls, and food trucks. At night, the Marine Fireworks display is also held.



6) Miyako Autumn Festival

Elaborately decorated float carriages parade through the city. There are also stage events at the plaza in front of the train station.



Salmon Half Marathon

A large-scale marathon event representing Miyako City that attracts runners from all over the



8) Miyako Salmon Festival

An event where you can buy salted dried salmon and enjoy various dishes using salmon and salmon roe. Held at Miyako City Fish Market.



Sanriku Railway **Rias Line**



Convenient for exploring Sanriku, the Sanriku Railway Rias Line runs along the coast to the north and south of Miyako City. Sanriku Railway was established in 1984 as Japan's first third-sector railway. Currently, it is the longest third-sector railway in Japan. connecting Kuji and Sakari stations.





Ride an event train!

Sanriku Railway operates event trains like the Kotatsu Train and Natural Disaster Learning Train. Money-saving tickets such as the All-line Free Pass for unlimited rides and the Kita Iwate Gurutto Pass that allows transfers between buses and trains

Tel. 0193-62-7000 (Sanriku Railway Passenger Services Department) https://www.sanrikutetsudou.com/en/





Miyako City Furusato Nozei

A website where you can find all specialties from Miyako! Benefit from tax deductions with the advantageous Furusato Nozei (Hometown Tax Program) here.







Grilled Sea Urchin



n-Don is a popular interactive gourmet delight from Miyak

into milk bottles by serving them over hot rice.

Enjoy seasonal ingredients like sea urchin and salmon roe packed

Round spiral patterned Karinto (fried

seaweed salt from Taro, and black

nostalgic hometown taste.

Fresh sea urchins grown in the nutrient-rich ocean are carefully

placed on an abalone shell and slowly grilled using a special oven.

cookies). Made with local products such

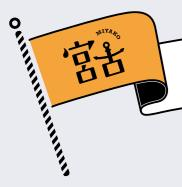
as the salt from Sanriku Miyako, wakame

soybean miso from Kawai, they have a

Mivako Umineko Maru

Assemble the cute packaging featuring the Miyako City

sightseeing boat "Miyako Umineko Maru", and enjoy a set of baked sweets and drip coffee.



Map & Accommodation Guide

The scenic spots and fun places in Miyako cannot all be visited in only a day. So why not stay the night, eat, drink and stop and smell the roses!

Area Code 0193

City Sightseeing Inquiries

Miyako City Tourism Division	68-9091
$\label{thm:minimum} \mbox{Miyako Tourism and Cultural Exchange Association} \ldots$	62-3534
Miyako Tourist Information Center	62-3574
Disaster Prevention Tour Guide (Taro Shiosato Station)	77-3305
Miyako Ryokan Hotel Information Center (Inside Tourism Information Center)	62-4060
$\label{thm:minus} \textbf{Miyako Guest House Information Center} \ (\textbf{Inside Tourism Information Center})$	62-3574
Taro General Office	87-2111
Niisato General Office	72-2111
Kawai General Office	76-2111
Taro Shiosato Station	65-7506

City Facilities

Roadside Station Taro (Taro General Office)	87-2971
Roadside Station Minato Oasis Miyako	71-3100
Roadside Station Yamabiko-kan	85-5011
Roadside Station Kuzakai-kogen	77-2266
Jodogahama Rest House	62-1179
Jodogahama Visitor Center	65-1690
Jodogahama Marine House	63-1327
Iwate Prefectural Fishery Science Museum	63-5353
Miyako City sightseeing boat "Miyako Umineko Maru"	65-8856
Miyako Fish and Vegetable Market	62-1521
Kawai Museum of Wood (Kawai General Office)	76-2111
Outdoor Activity Center	64-8054
Miyako City Omoe Fishery Activity and Exchange Center	68-2301
Factnia Miyako	63-4166

City Accommodations

Ryokan (Inns)
1 Yamadaya Bekkan
2 Settai Ryokan
3 Kadosaka Ryokan 72-2373
4 Umikyu Ryokan
5 Sato Ryokan
3 Mikawa Ryokan
Hotels

	Hotels	
7	Miyako Hotel Sawadaya	62-7711
8	The Park Hotel Jodogahama	62-2321
9	Hotel Omiya	62-3660
10	Hotel Art City	65-1511
•	Kyukamura Rikuchu-Miyako	62-9911
Ð	Greenpia Sanriku Miyako	87-5111
₿	Nagisatei Taro-an	87-2002

(Miyako Pocket Travel Guide Q 📉 https://www.kankou385.jp/





Kawai Area



Business Hotels



3 Hayachine Sanso Cottage 78-2116

1 Hotel Miyako Hills Station 63-2001









Nearby **Spots**

Based in Miyako City, explore the highlights of the Sanriku coast and Iwate Prefecture. There are plenty of recommended spots to discover, from World Heritage sites and natural landscapes to town strolls for interacting with the locals.







Morioka City

Morioka City is the capital of Iwate Prefecture. It has a station for the Tohoku Shinkansen and serves as a starting point for trains and buses to Miyako City. With its historical buildings and castle ruins, Morioka is an ideal place for town strolls.



Tono City (Denshoen Park)

Tono City is known for being featured in the Tono Monogatari (Tale of Tono). It is filled with attractions such as the well-known Oshirado Hall in Tono Denshoen Park, Tono Furusato Village which conveys the lifestyle of the mountain village, and Kappa-buchi where the legend of kappa remains.



Kuji City (Kosode Coast)

Kuji City is famous as the filming location for the drama "Amachan." It's also known as Japan's top amber-producing area, and the inland Yamagata area is home to Hiraniwa Highland known for its



Iwaizumi Town (Ryusendo Cave)

Iwaizumi Town is home to Ryusendo Cave, one of Japan's three major limestone caves. The town is also known for Iwaizumi Yogurt, which attracts orders from all over the country. Many people also enjoy strolling through the Ureira Shopping Street



Tanohata Village (Kitayamazaki)

Kitayamazaki area, characterized by a series of 200-meter cliffs, is a prominent scenic spot in northern Iwate Prefecture within the Sanriku Fukko National Park. The Sappa Boat Adventure, which offers views of the cliffs from the sea, is particularly popular.

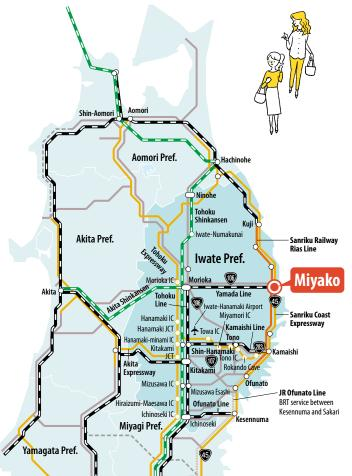


Hiraizumi Town

(World Heritage Site Hiraizumi)

Hiraizumi town is a World Heritage site. Explore the Konjikido (Golden Hall) of Chusonji Temple that preserves the golden culture of the Oshu Fujiwara clan, and the Motsuji Temple renowned for its Pure Land garden. It's also the starting point of Yoshitsune's Legend Escaping Further North.

Access Guide



Railway Approx. 2hr 10min (Tohoku Shinkansen) Approx. 2hr 20min (Yamada Line) Miyako Approx. 35min (Tohoku Line) Approx 1hr 20min (Tohoku Line)

	Airplane	
Sapporo	Approx. 55min	
Nagoya	Approx. 1hr 10min	Hanamaki
Osaka	Approx. 1hr 20min	
Fukuoka	Approx. 2hr 5min	
Kobe	Approx. 1hr 30min	
*Bus service i to Morioka St	s available from Handation	amaki Airport
	Bus/Car	

o Morioka St	ation	·
	Bus/Car	
1116	Appox. 500 km	Morioka-minami IC
Urawa IC	Tohoku Expressway	MOTIOKA-IIIIIAIIII IC
Sendaiko-kita IC	Approx. 227 km	Miyako-chuo IC
Jellagiko-kita ic	Sanriku Coast Expressway	MIYAKU-CIIUU IC
Morioka-minami IC	Approx. 82 km	
INUTIONS THIIIISHIFT	National Route 106	
Tokyo	Approx. 9hr	Miyako
TORYO	Overnight Bus	Wilyako
Morioka	Approx. 1hr 40min	
Monoka	Bus 106 (Express)	

Public Transportation

Miyako Station	63-7727
Sanriku Railway Inquiries	62-8900
lwate Kenpoku Bus Miyako Sales Office Miyako Branch	64-6060
Iwate Kenpoku Bus Miyako Station Front Information Office	62-3620

Taxi

Sansha Taxi	62-4321
Kawasaki Taxi	62-3337
Maruyoshi Taxi	64-1212
Kubota Taxi	67-2121
Tsugaruishi Taxi	67-2323
Masaki Taxi	87-2727
Kawai Kotsu	76-2026

Rent-A-Car and Chartered Buses

JR Rent-A-Car Miyako Sales Office	65-1955
Toyota Rent a Car Iwate Miyako Station East Office	64-0100
Miyako Sightseeing Drive Club	62-2205
Nippon Rent-a-Car Miyako Sales Office	63-8195
Nissan Rent a Car Miyako Office	77-4723
Rias Kanko	62-7075
Orix Rent-a-Car Sanriku Miyako Ekimae Rental Site	77-5601

Tourism Inquiries Tourism Section, Industrial Promotion Dept., Miyako City https://www.city.miyako.iwate.jp

Postal Code: 027-8501 1-30 Miyamachi 1-chome, Miyako, Iwate Tel. 0193-68-9091 (Excl. weekends/holidays) Fax: 0193-63-9120



Miyako Tourism and Cultural Exchange Association https://kankou385.jp/

Postal Code: 027-0052 1-80 Miyamachi 1-chome, Miyako, Iwate Tel. 0193-62-3534 Fax: 0193-62-7030

